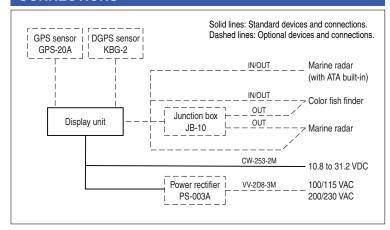
SPE	CIFICATION	NS		
Type nan	ne		GTD-110/150	
Display GTD-110			10.4 inch High Brightness TFT Color LCD	
			15 inch High Brightness TFT Color LCD	
Map mode			Mercator projection	
Display mode			North-up, East-up, South-up, West-up, Course-up	
			(Waypoint), Head-up, Centered North-up	
Track zooming range			0.01 to 3600 nm (or 0.02 to 6600 km)	
Display			Below latitude 75 degree	
, ,			1, 2, 5, 10, 20, 30, 60, 120, 300, 600 sec	
	3		0.01, 0.02, 0.05, 0.1, 0.2, 0.5, 1.0, 2.0, 5.0, 10.0 nm (km)	
	No. of plots		2000, 4000, 7000 (maximum plot) x 7 blocks	
	Track color		7 colors	
Position data display			Lat/lon, Loran-C LOP	
Navigation data display			Own ship's position, Own ship's course, Own ship's speed	
			Waypoint position, Waypoint bearing, Waypoint distance	
			POB position, POB bearing, POB distance, Cursor posi-	
			tion, Cursor bearing, Cursor distance	
Position registration			8300	
Mark color			7 colors	
Mark shape			$\bigcirc, \Box, \nabla, \times, \diamondsuit, \diamondsuit, \triangle$	
			(The marks ☆, ◇, △ are only useable in Mark Editing mode)	
Mapping Mapping nodes  Display color			500 points x 7 blocks	
			7 colors	
Other ships plot			10 ID x 1000 points	
Route me	emory		50 routes x 50 waypoints	
Chart			C-Map NT / NT+ / NT MAX	
Data card			C-Map User C-Card	
Alarm			Arrival, POB, Cross track error, Depth, Grounding	
Positional correction			By cursor or by lat/long data	
Magnetic compass correction			Manual, Auto	
Input dat	a format		NMEA 0183 Ver 2.0/1.5 (GGA, GLL, VTG, ZDA, RMC,	
·			MSS, MTW, TTM)	
Output data format			NMEA 0183 Ver 2.0 (APB, GGA, GLL, VTG, XTE, ZDA, GTD)	
Memory backup			By Lithium battery (for SRAM backup) and Non-volatile ROM	
Other fur	octions		Loran-C LOP, Ring markers	
Power supply voltage			10.8 to 31.2 VDC	
Power co	nsumption:		Less than 20 W (at 24 VDC)	
		GTD-150	Less than 40 W (at 24 VDC)	
Operating temperature			-15°C to +55°C (+5°F to +131°F)	
Waterproof			Resistive against driven water, in compliance with IPX5	

# **CONNECTIONS**

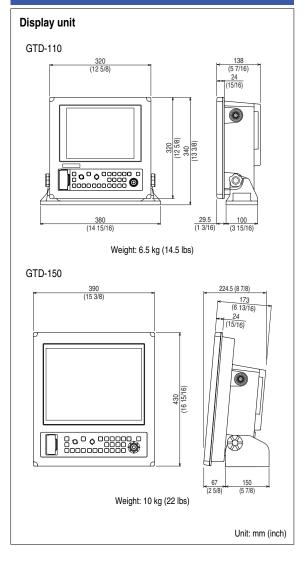


### **EQUIPMENT LIST** Standard equipment GTD-110/GTD-150 With hard cover DC power cable CW-253-2M 5P connector fitted one end F-7161 Operation manual 93151542

# **Options**

_				
GI	PS sensor	GPS-20A	For GPS signal reception	0.6 kg
D	GPS sensor	KBG-2	For GPS signal reception	1.8 kg
Ju	unction box	JB-10	1-IN/3-OUT	0.42 kg
Po	ower rectifier	PS-003A	With two 5 A fuses	2.8 kg
ΑC	C power cable	VV-2D8-3M	Flying leads on each end	3 m

## **DIMENSIONS AND WEIGHT**



• Design and specifications are subject to change without notice.



2-13-24 Tamagawa, Ota-ku, Tokyo, 146-0095 Japan Tel: +81-3-3756-6501 Fax: +81-3-3756-6509 Uenohara Office:

5278 Uenohara, Uenohara-shi, Yamanashi, 409-0112 Japan Tel: +81-554-20-5860 Fax: +81-554-20-5875

www.koden-electronics.co.jp



Safety

To ensure proper and safe use of the equipment, please of the equipment o To ensure proper and safe use of the equipment, please carefully

For details, please contact:



10.4-inch/15-inch Color LCD **Chart Plotter** 

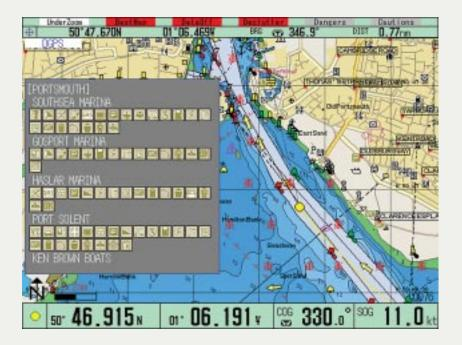
# GTD-110/150

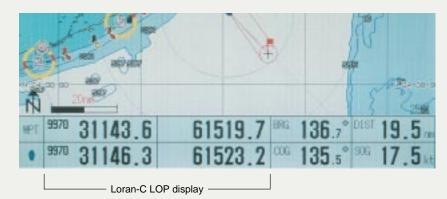


Wherever you go, you can rely on it!

# Koden Chart Plotter GTD-110/150, the best choice for safe navigation and effective fishing!

# **FEATURES**





# The LOP display

The LOP (Line Of Position) display is still widely used among many fishermen in the world. The GTD-110/150 has the facility to show the Loran-C LOP display, easily switched from Lat/Lon display.

# High brightness, wide angle Liquid Crystal Display

The GTD-110/150 offers a steady, crisp, flicker free image on a 10.4 inch (GTD-110) or 15 inch (GTD-150) high grade Liquid Crystal Display in a broad range of lighting conditions, bold contrast in daytime and finely defined in nighttime. The display has a wider viewing angle allowing monitoring from the sides as well as up or down.

# Electronic seamless data base charts

Seamless technology offers large area coverage at constant range scale, with the best available details.

The GTD-110/150 support C-Map NT, NT+ and NT MAX.

Combination of GTD-110/150 and enhanced chart C-Map NT MAX improves utilization revolutionary. C-Map NT MAX provides a wide variety of navigation information such as lighthouses, buoys, contours, tides, currents and so on.

# Various marks and greater numbers of ship's track

Marks are available in 7 different shapes and 2 kinds of size, up to 8,300 marks are available in total. Ship's track is available in 2 kinds of thickness and 7 colors, up to 49,000 points can be plotted on the ship's track. (7,000 points in 7 groups/tracks are also possible)

# MARK TRACX BCALE POWER R POWER R POWER R POWER R POWER COLOR COLOR

### Operation "easy"

Rotary controls and keypads, these operating devices are easy to find and straightforward to use. Further, symbol marking, track plotting and picture setting functions are individually grouped on the operating panel, permitting quick and effective operations. The newly added CANCEL key allows you to return to the last setting when you press a key by mistake.

# Radar Plotting

This feature permits tracked radar plots to be overlaid on the screen, when a radar set with an ATA (Automatic Tracking Aid) function is connected to the GTD-110/150. The maximum numbers of ship's track are 10, with 1,000 plotting points each. Each track can be modified in terms of mark size, track thickness, color, course line display yes/no, etc.

Display example:

This picture shows the ship's tracks of own ship with ship's profile mark and other ships in different colors.



# Compact and waterproof

Where to install? The choice is yours. Track Display can be installed anywhere on the boat, on the table, tilted console or even on the fly bridge, thanks to a strengthened waterproof design, conforming to the IPX5 requirements.

# Data security

Even in the event of a system lock up or crash, all storage data is securely protected from accidental erasure by a double layer memory.

# The POB marking

This feature allows instant marking of the location of an accident such as man overboard at a press of the POB (Person Over Board) key. This key can also be used as an instant event key.



Navigate with confidence!